

CHC Geomatics Office 2.0

01 Introduction

TABLE OF CONTENTS

- 1.0 Introduction
- 2.0 Key Features



CGO2.0 Interaction

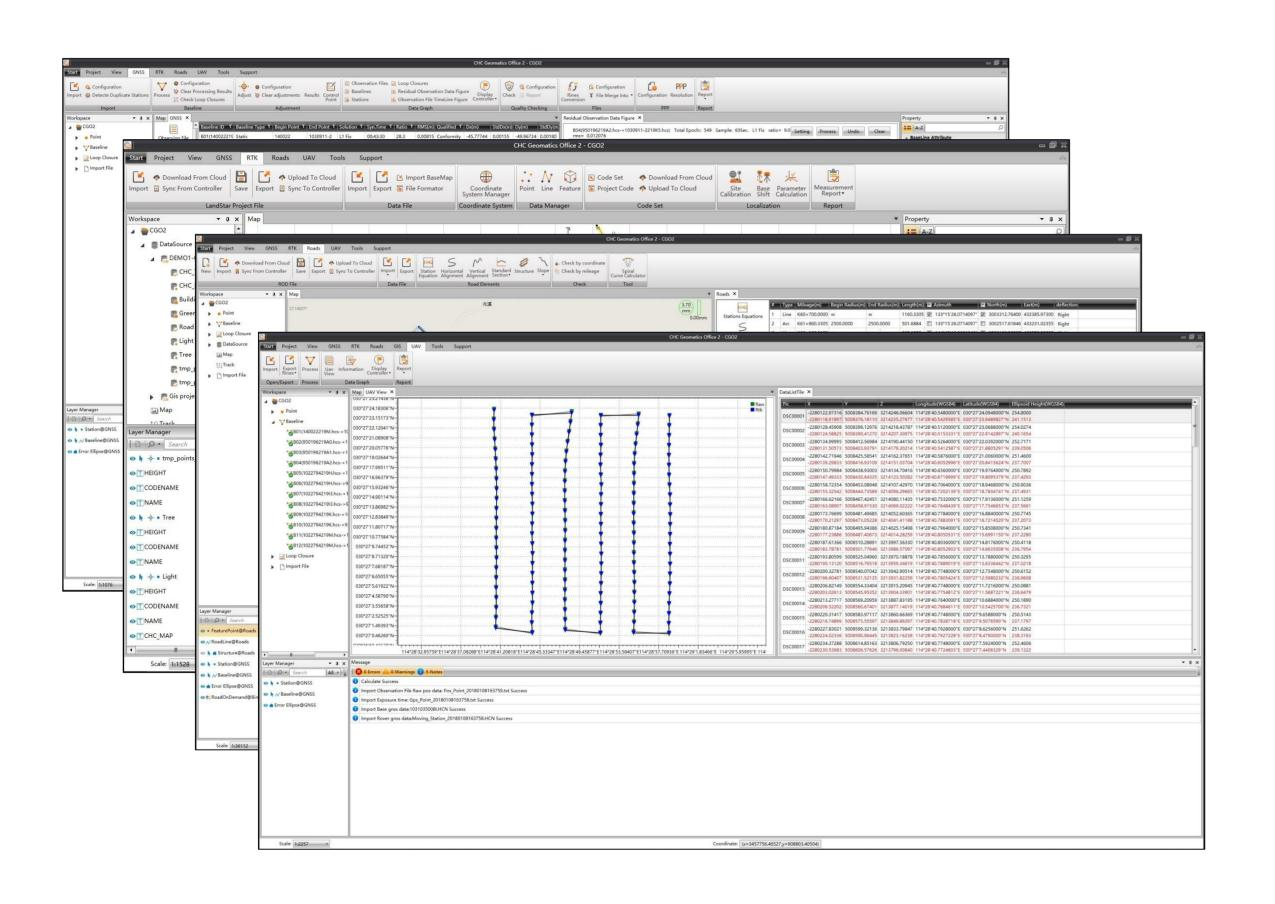
GNSS LandStar 7 Road **UAV**

Overview

CHC Geomatics Office Software (CGO) 2.0 is a powerful office software, designed for engineers as an integrated platform to make a link between field and office workflow from multiple sensors and generating rich deliverables.

- GNSS post processing
- RTK field data editing
- Road data processing
- UAV data processing

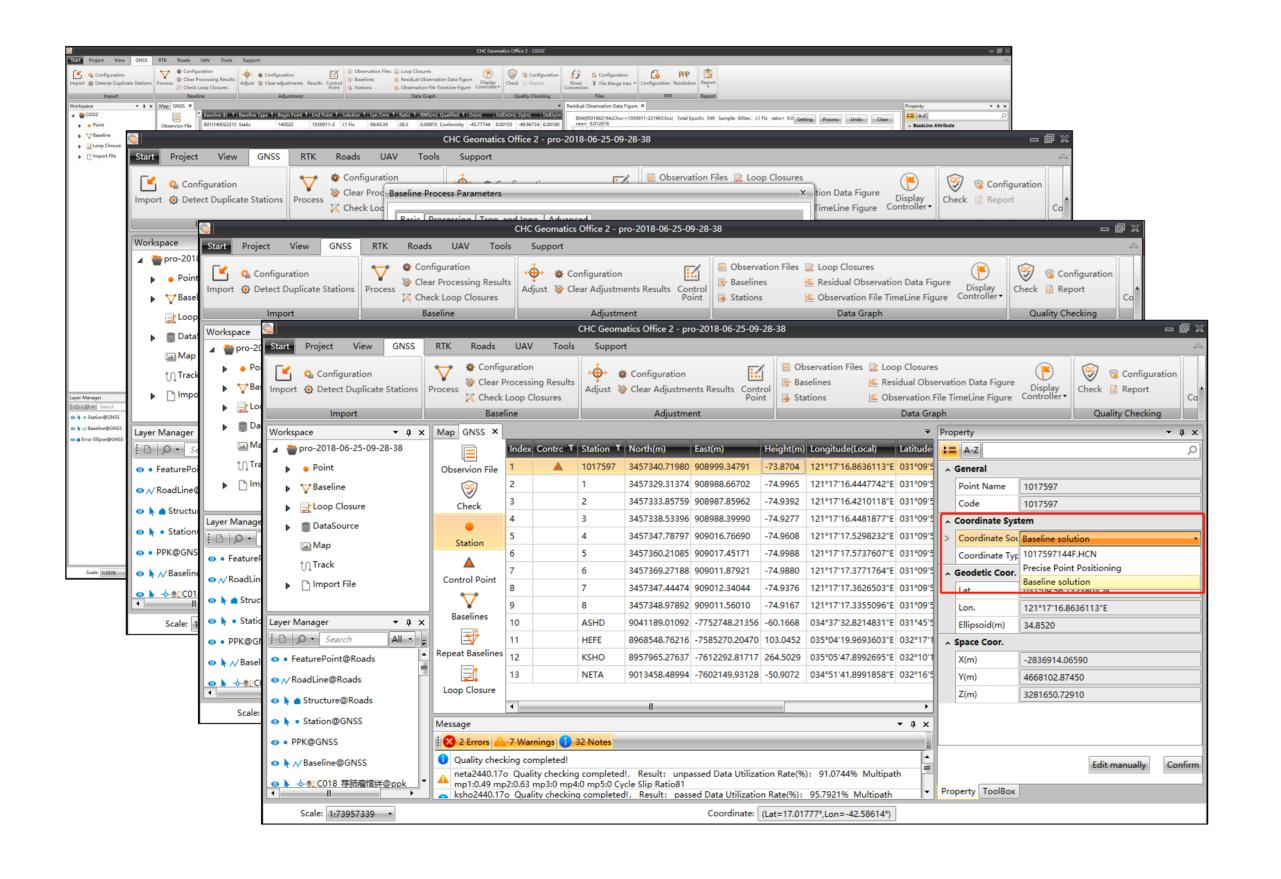




More Processing Modules

- Process data with Static, PPK, PPP algorithms in the GNSS module
- Edit surveyed features and use PPK post-processing results to correct field coordinates in the RTK module
- Check and input designed road elements for road stakeout in the Road module
- Get corrected UAV track coordinates by using both RTK and PPK algorithms in the UAV data processing module

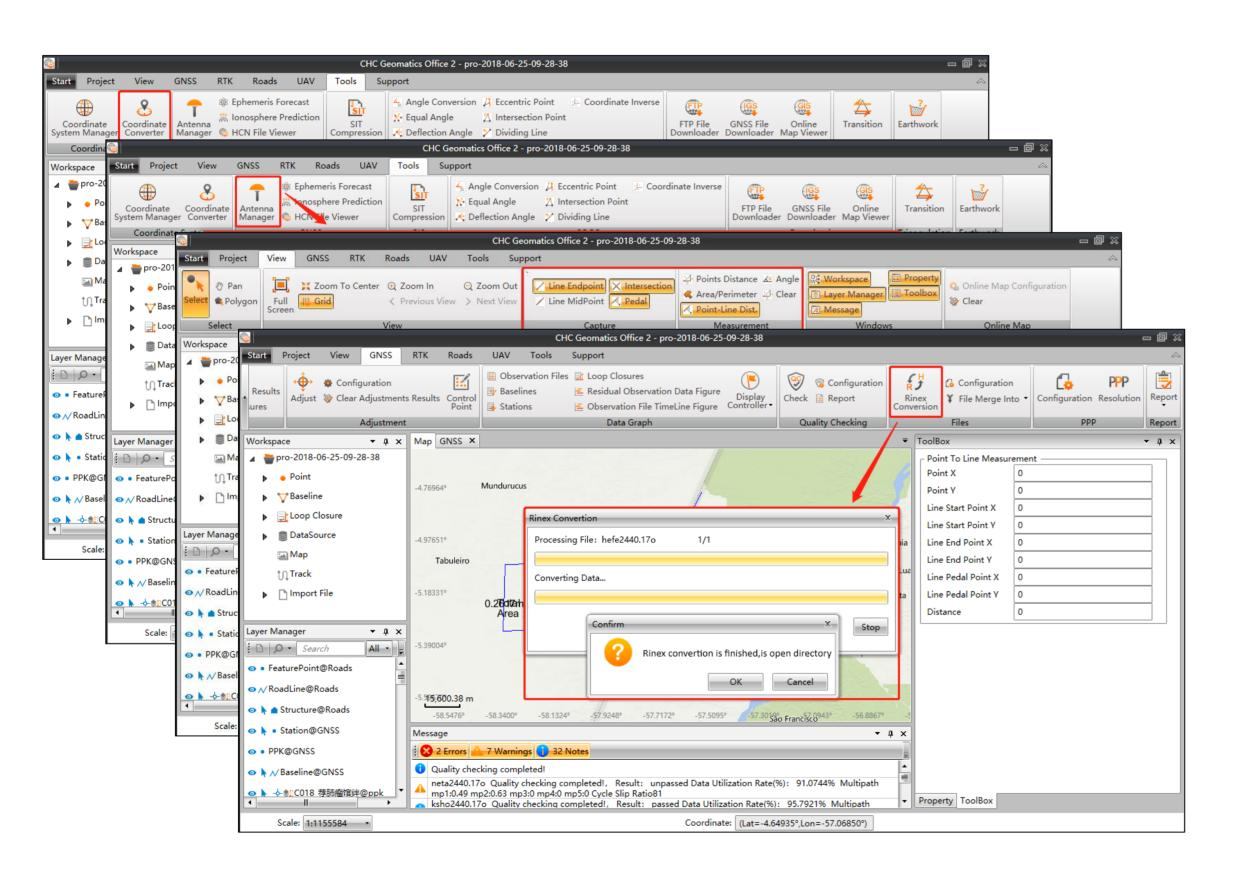




Fast Post-processing Engine

- Deliver absolute accurate georeferenced positions with faster, reliable and accurate baseline processing and adjustment algorithms
- Have ability to process GPS, GLONASS, BeiDou and Galileo static or dynamic data
- Support intuitive post-processing workflow with quality check, selectable online map and CORS reference data downloading
- Support auto-saved results in all procedures which make station coordinates easier to compare and correct



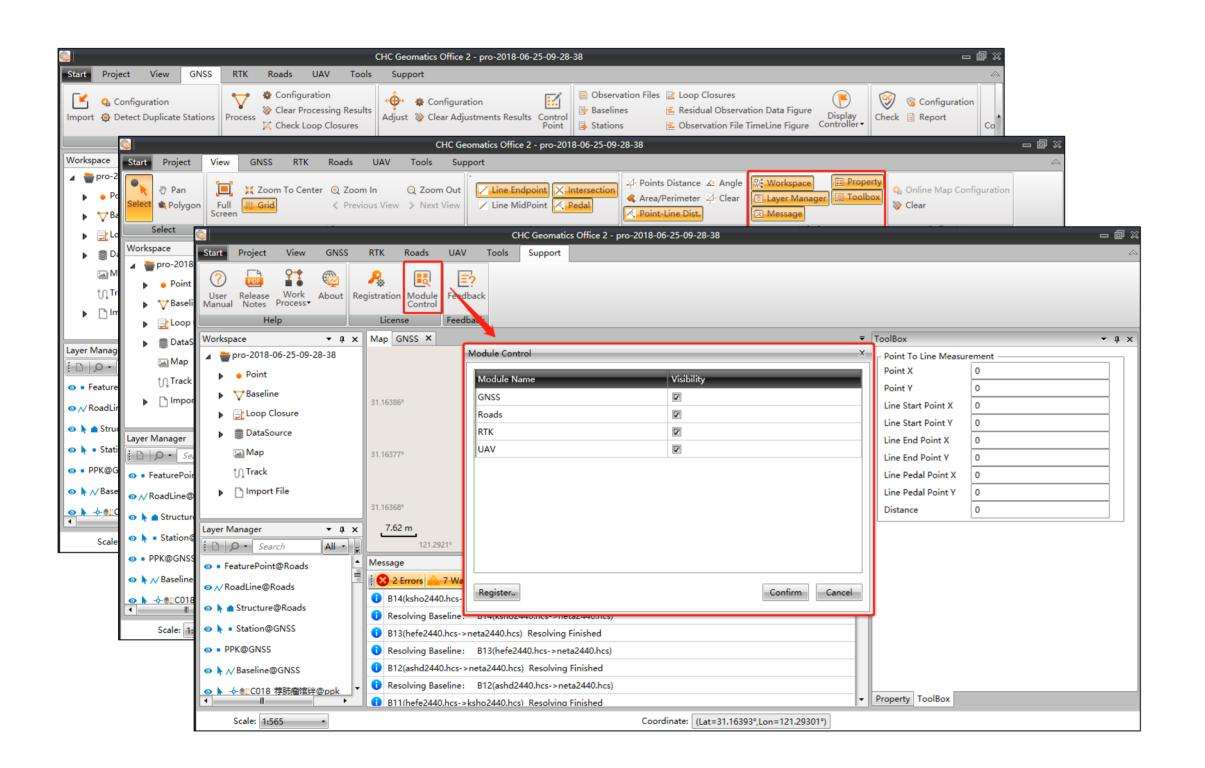


More Tools

CGO 2.0 offers access to different tools to make office work easier by using:

- Coordinates converter
- Antenna manager
- TIFF map compressor (SIT)
- Angle calculator
- Distance and volume calculation functions
- RINEX converter
- Observation split and merge tools





More Intuitive Interface

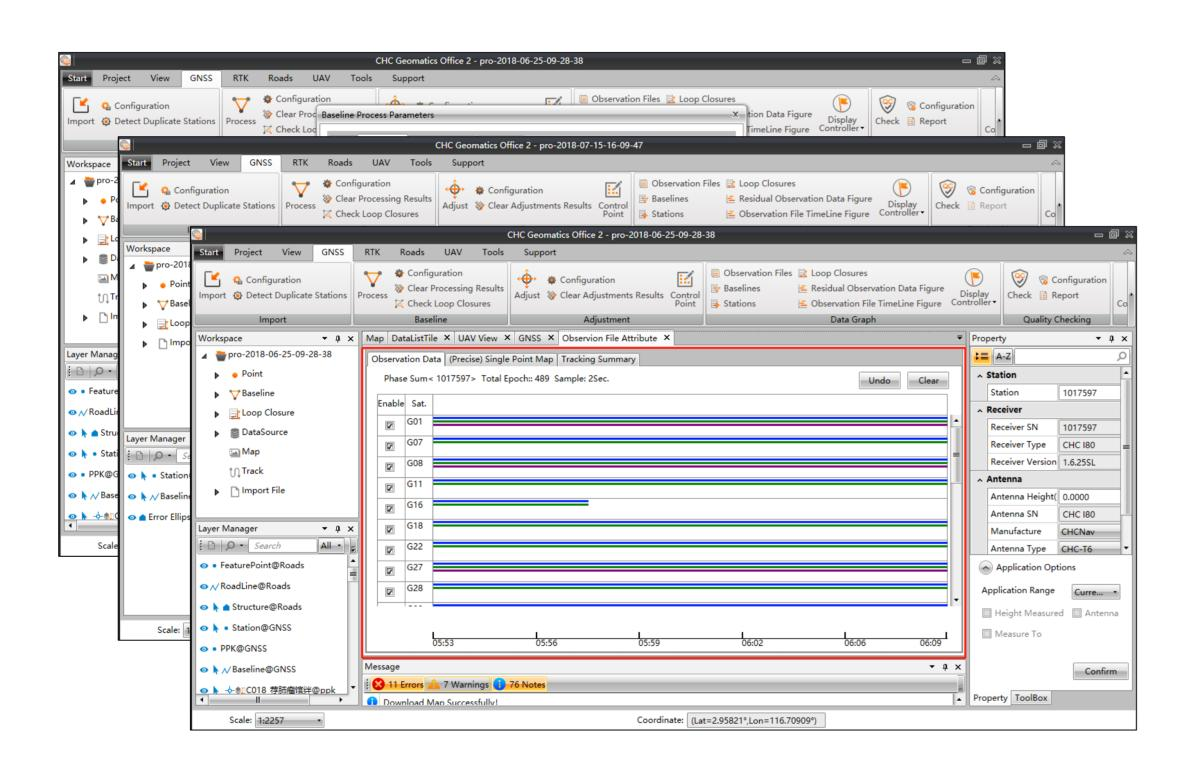
- Follow the ease-to-use interface to complete workflow
- View guidance in the user-friendly message box
- Have ability to customise layout and modules displaying which makes the software adapt to your working habits

02 Key Features

TABLE OF CONTENTS

- 1.0 Introduction
- 2.0 Key Features

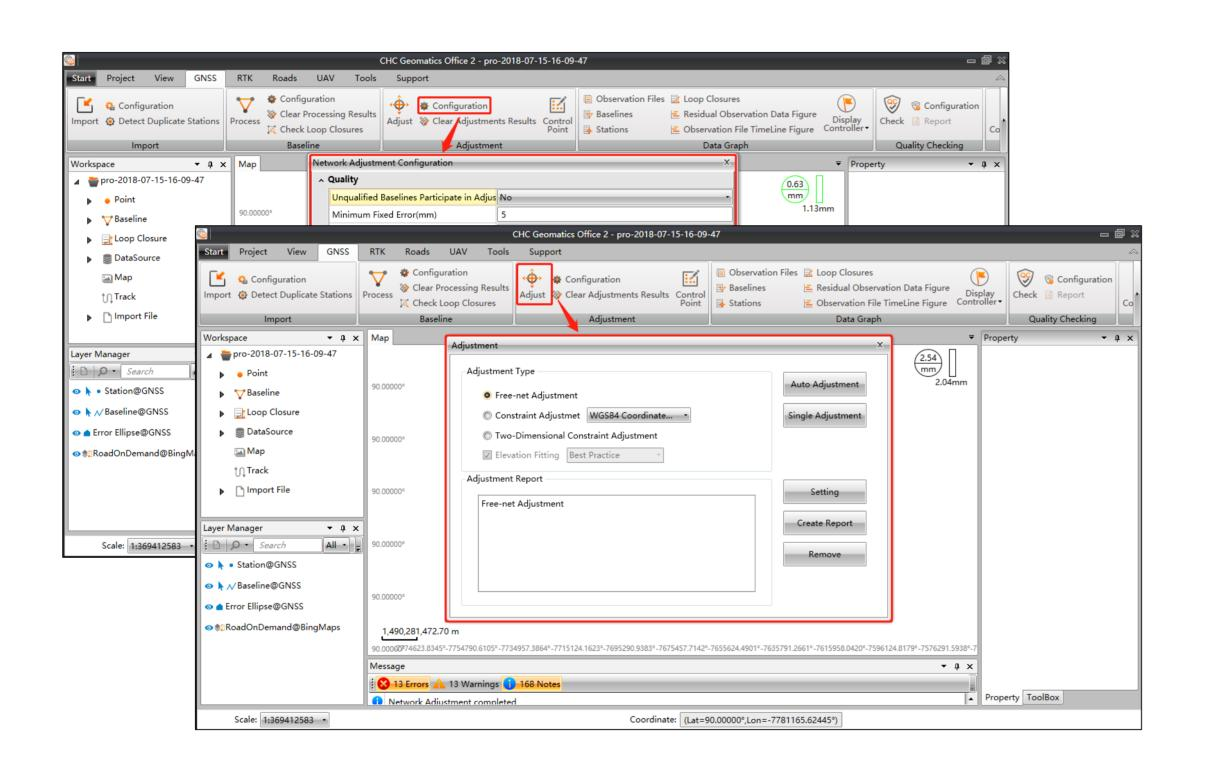




Effective Post-processing Function

- Post-process static and dynamic data with PP, PPK,
 PPP, DGPS algorithms
- Provide stable and accurate baseline processing result (H: 5 mm + 1 ppm × D, V: 10 mm + 1 ppm × D) and support high-speed processing algorithms for the baseline (take only 20 s to process a baseline with 24 h duration)
- Check the observation file figure for obtaining accurate result

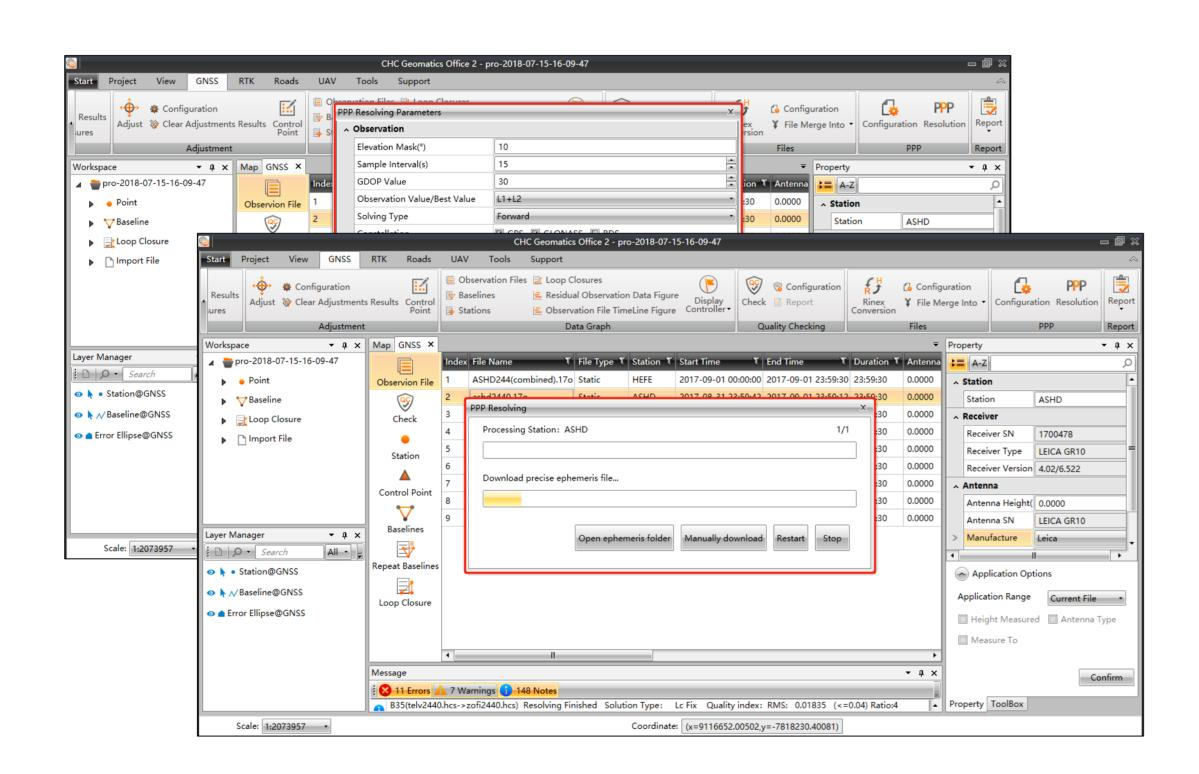




Powerful Adjustment Function

- Configure parameters of data quality, baseline weighting, adjustment methods and network reference factor
- Support one-click adjustment including 3D and constraint network adjustment

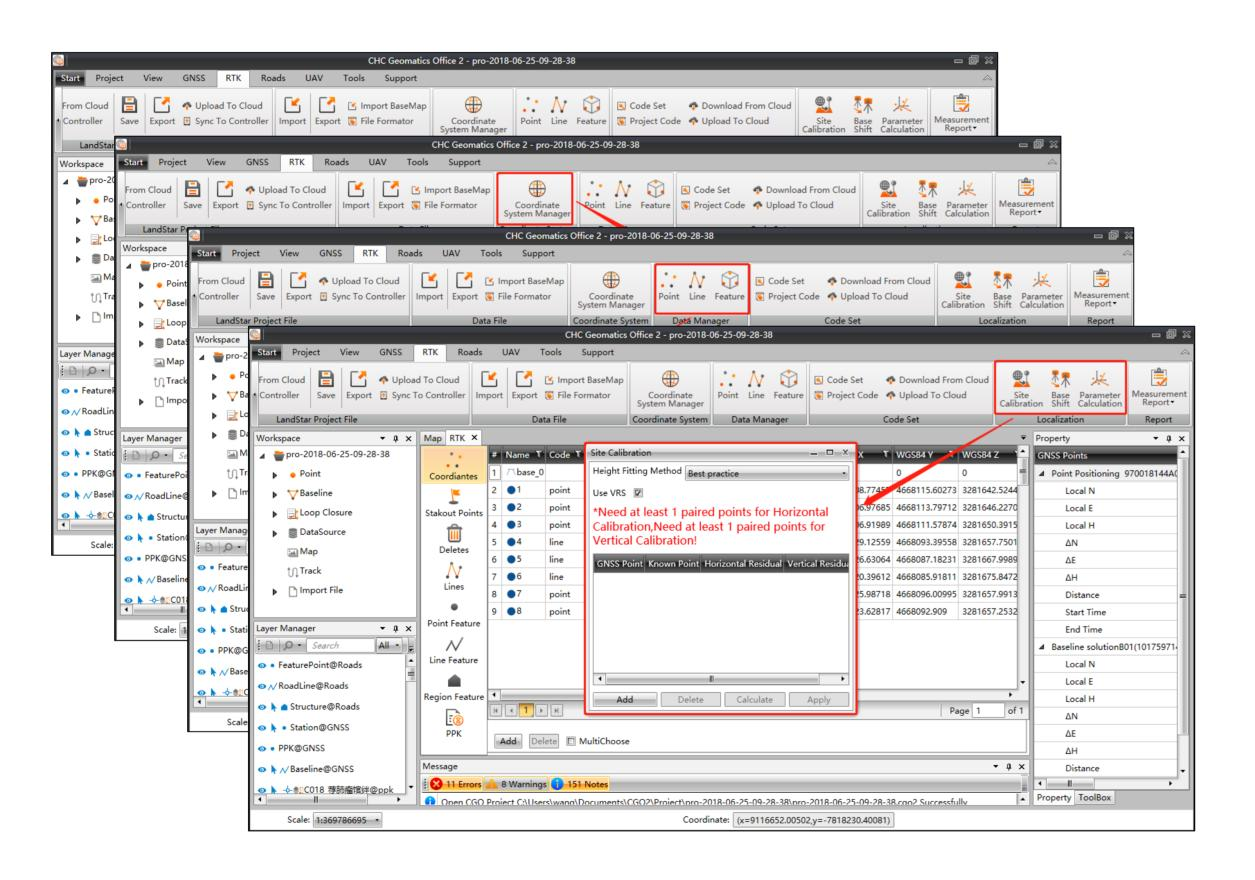




Accurate PPP Solution

- Configure parameters of observation file,
 environment and ephemeris
- Provide accurate results after processing with autodownloading of precise ephemeris

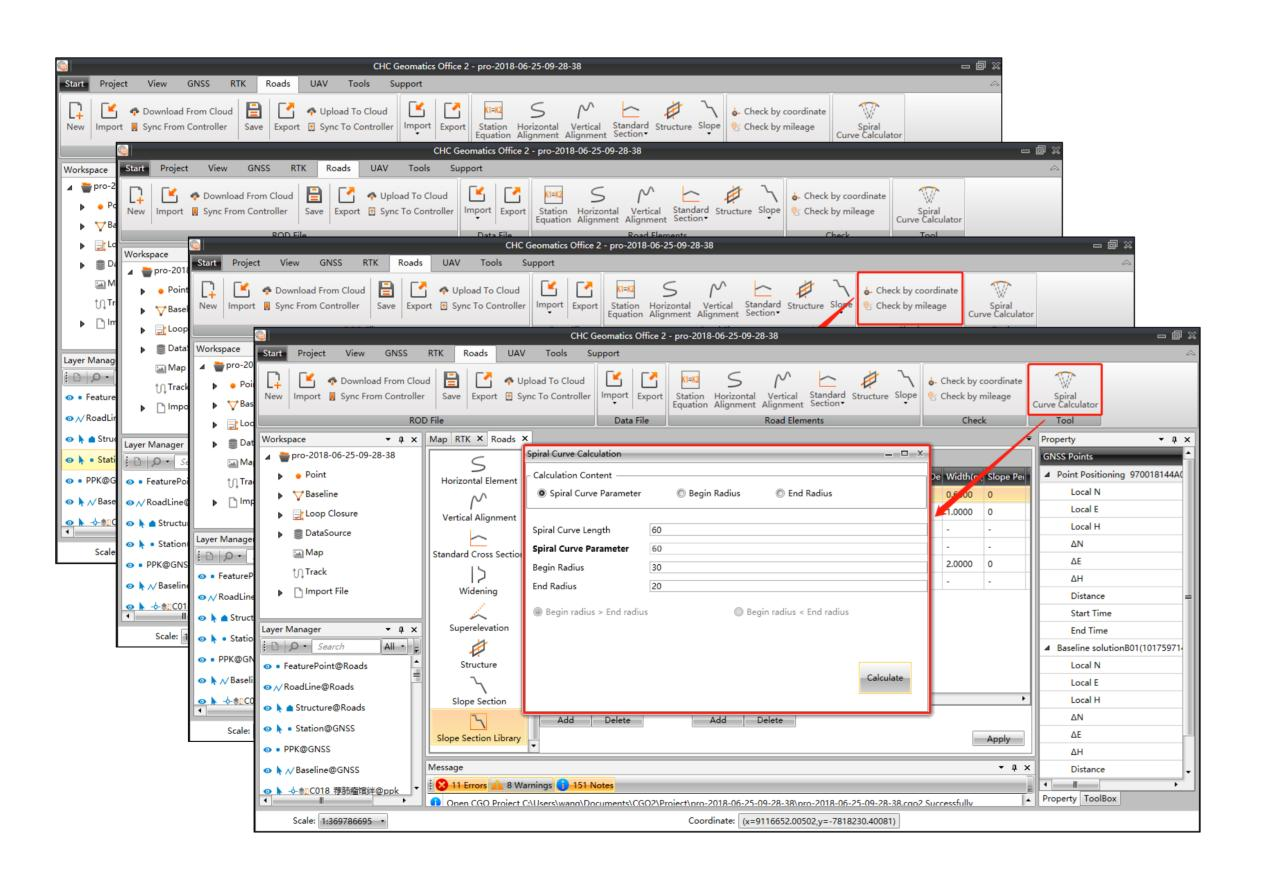




Seamless Field-to-office Work

- Use PPK post-processing results to correct RTK data
- Configure coordinate system, points and features, localisation, base shift and base maps of imported projects and exporting for filed application

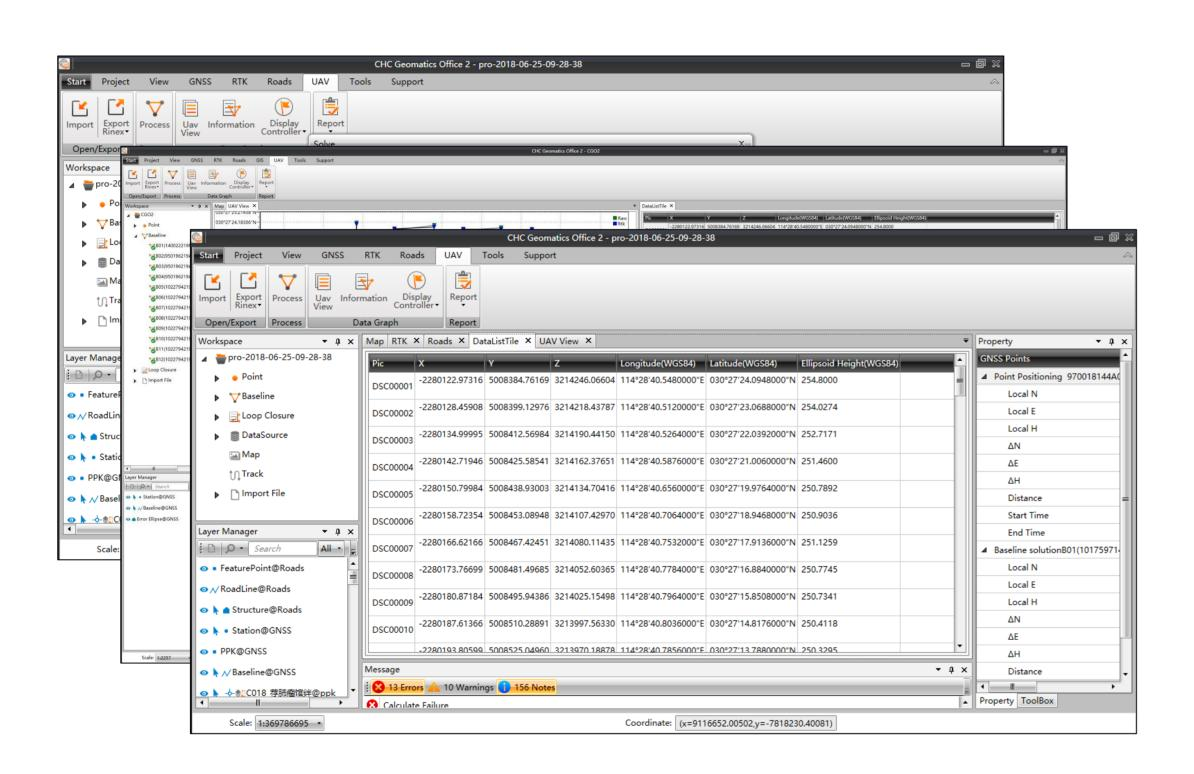




Convenient Road Editor

- Support user-friendly road elements editing with Excel data pasting
- Edit road centerline, alignments, sections and slopes data along with facilities such as ditch and bridge
- Check road data by coordinates or mileage
- Support spiral curve calculator for calculating the spiral curve parameter, start radius and end radius

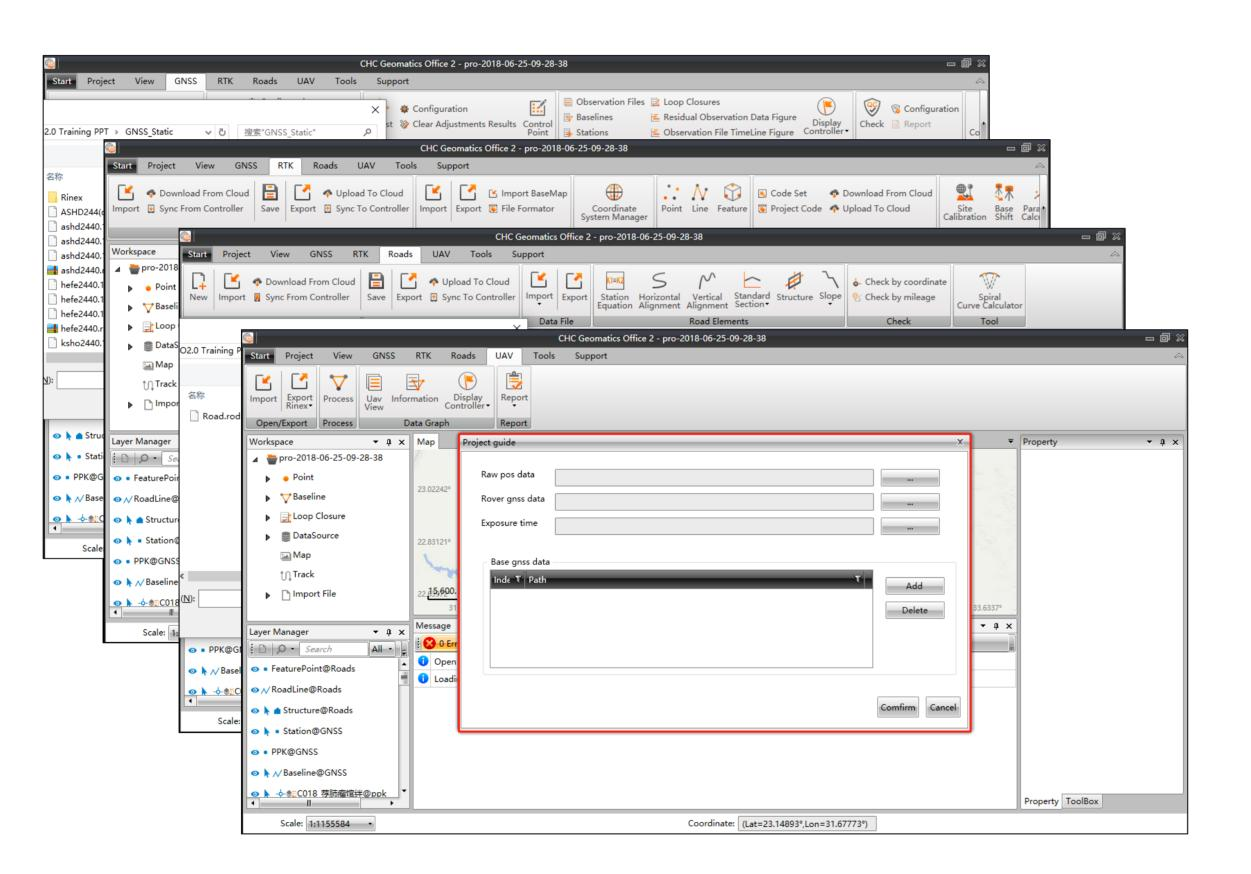




Fast UAV Data Processing

- Get corrected UAV track coordinates by using both RTK and PPK algorithms
- Support UAV track display with both positioning data and RTK data
- View corrected UAV track coordinates of each capture

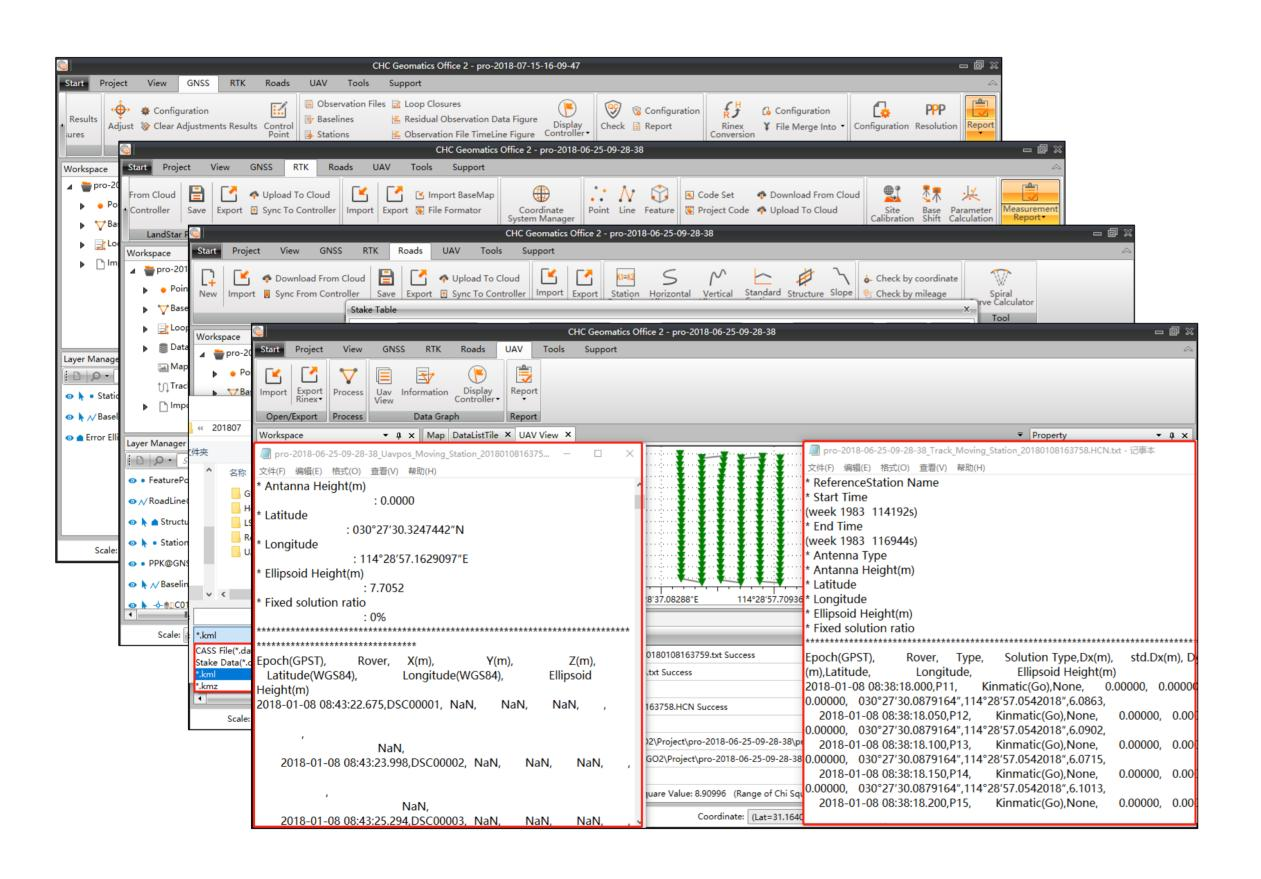




Extensive Import Files

- Support .HCN (CHC observation format), .O (RINEX file format), .NOV, .BD9, .D, .N, .G, .C, .L, .P, .HRC files in GNSS module
- Support .csv, .txt, .dat files in RTK module
- Support .rod in Road module
- Support GNSS data files (.HCN, .O, .NOV, .BD9, .D, .N, .G, .C, .L, .P, .HRC) and UAV positioning data files (.txt) in UAV module

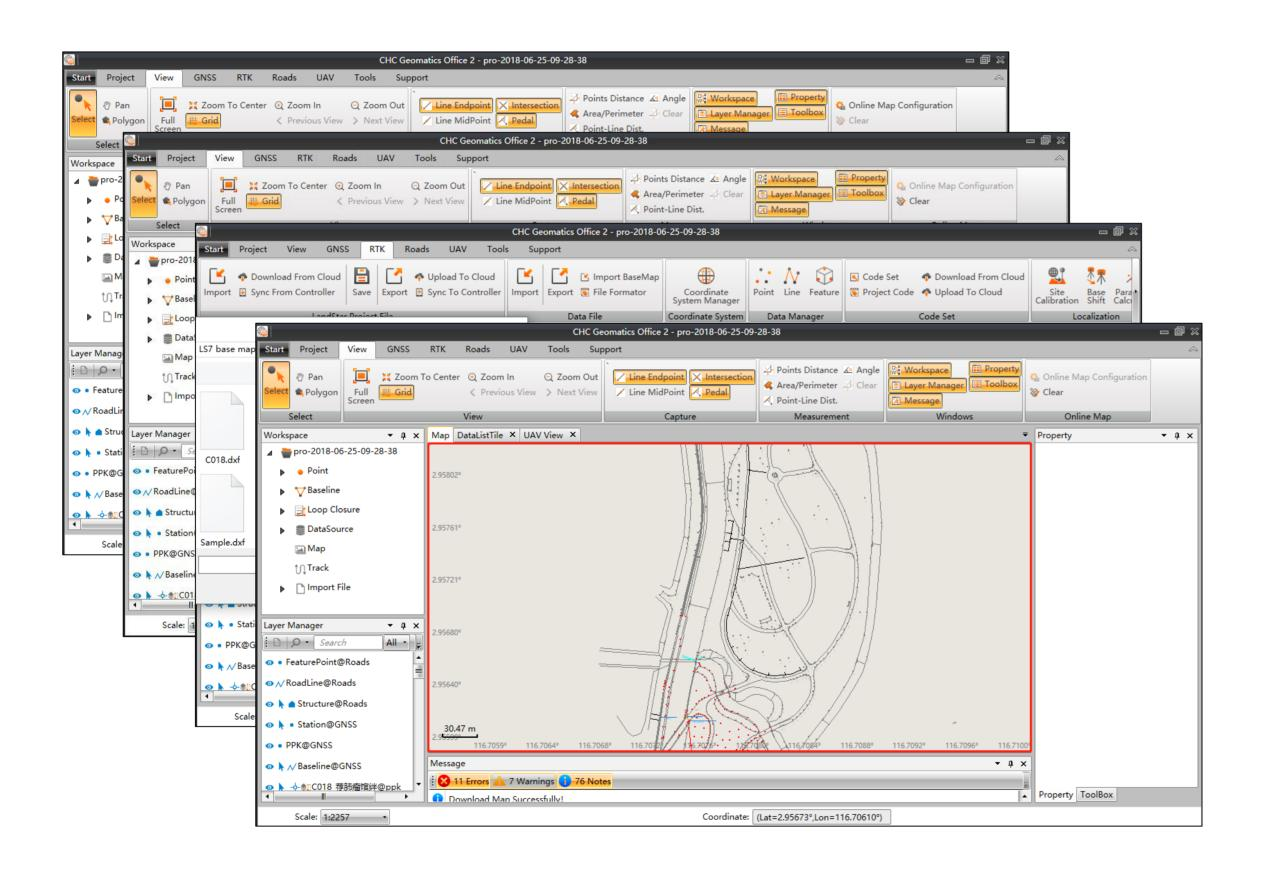




Extensive Export Files

- Support reports as .HTML and .txt files in GNSS module
- Support reports as .KML, .SHP, .DXF, .HTML, .csv, and
 .RAW files in RTK module
- Support reports as .dat, .csv, .KML and .KMZ files, and allow for saving the road file as a .rod file in Road module
- Support reports as .txt files in UAV module

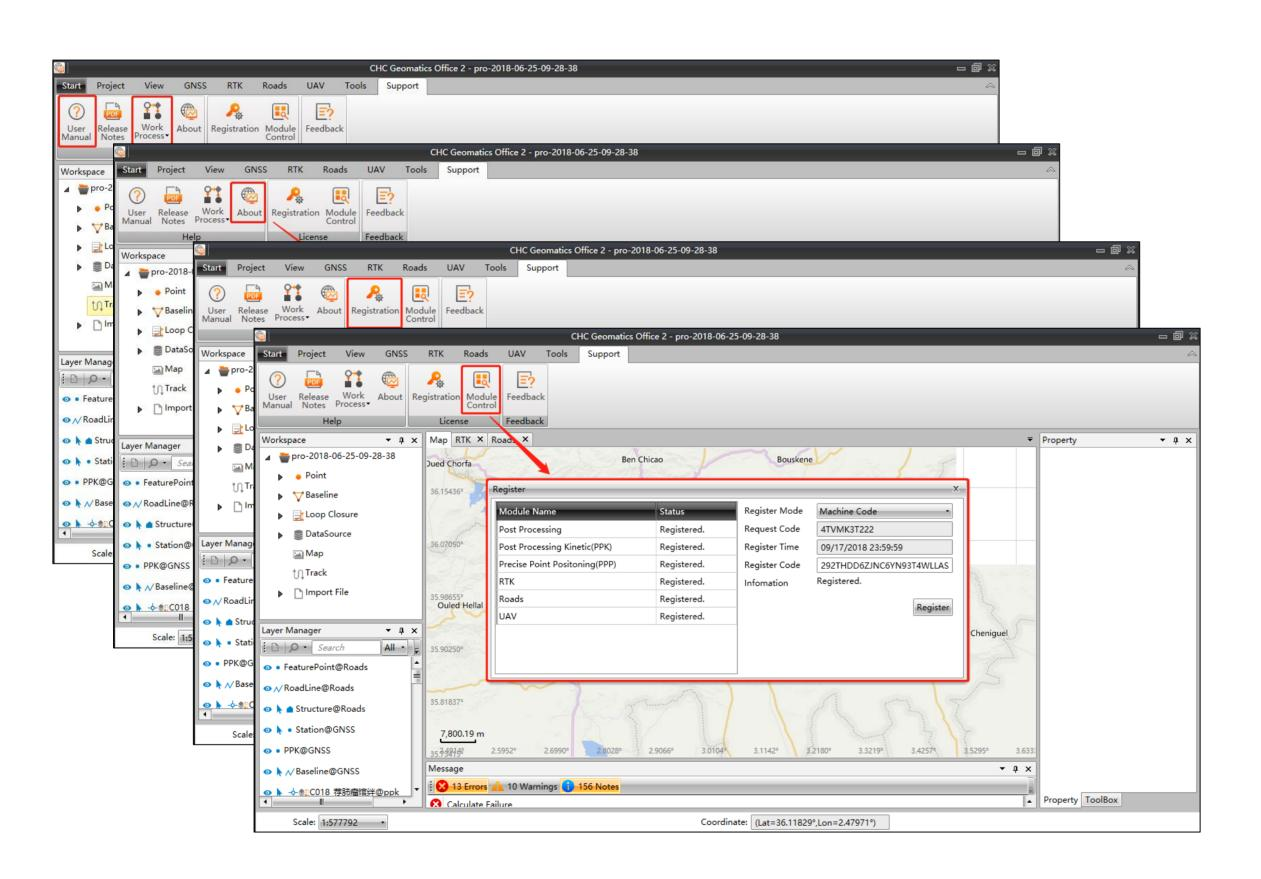




Various Base Maps

- Support Bing Map, OSM, WMS and WMTS as online maps
- Support .DXF, .SHP and .SIT files as offline base maps





Embedded Help Files

- Call out user guide and work flows by one click
- View the software information
- Support modular registration and display control



In the United States, contact

iGage Mapping Corporation +1-801-412-0011

www.igage.com/cgo2

For demos, pricing and additional information.

30-day fully functional demos are available by software code.

THANKYOU



Make your work more efficient